BE A PART OF THE FUTURE OF WEST OKLAHOMA CITY.



g a r d n e r TANENBAUM









Occupying the northeast corner of W Reno Ave. and Sara Rd., Westgate Park is located in the fastest-growing county in the state. Conveniently located in close proximity to both Kilpatrick Turnpike and I-40, this property is just minutes from downtown and provides a direct route to Will Rogers World Airport now that the

Kilpatrick Turnpike is complete.

æ

Westgate Park is 100 acres of prime land suited for multiple usage. It is currently home to a 200,000 sq. ft. Class A office building, additional office, retail and restaurant space, a multifamily apartment community, Westgate Park Apartments, as well as space for additional industrial and warehouse usage.

15k vehicles travel per day

Close proximity to Kilpatrick Turnpike

Over 1k daytime employees onsite



PROPERTY OVERVIEW

Now leasing for space in the Westgate Park office and retail development. Phase I includes one 10,500 SF retail building and one 10,500 SF office building. Located just south of the flagship, Class-A, Westgate One office building. This property fronts Reno Ave and has immediate access to seating surrounding the pond. This is a perfect place for retail services to the existing 700 employees of Westgate One, as well as the residents of the area.

SUMMARY

Available SF	1,750 - 10,500 SF
Lease Rate	\$18.00 SF/yr
Lease Type	Modified Grass
Building Size	10,500
Market	Oklahoma City
Submarket:	Mustang, Yukon
CAM:	\$1.25/SF

LEASE OPPORTUNITY







HIGHLIGHTS

- » Ample Parking
- » Proximity to Retail
- » Expansion Opportunities

- » New Modern Construction
- » Signage Opportunities
- » Direct route to Will Rogers World Airport with
- completion of the Kilpatrick Turnpike



RETAIL

LEASE OPPORTUNITY



LOCATION OVERVIEW

Located in developing Westgate Park on the northeast corner of W Reno Ave and Sara Rd in the fastest growing county in the state! Conveniently located to both Kilpatrick Turnpike and I-40 and just minutes from downtown. Continued expansion of the turnpike provides a direct route to Will Rogers World Airport. This phase I retail project sits on the corner of the development that fronts Reno Ave.

AREA DEMOGRAPHICS

POPULATION	2 MILE	5 MILES	10 MILES
Total Population	24,916	125,214	415,595
Median Age	35.9	36.9	36.3
Median Age (Male)	35.2	35.9	35.2
Median Age (Female)	36.5	38.0	37.5
Households	9,487	47,624	160,097
# of persons per HH	2.62	2.61	2.55
Average HH Income	\$92,331	\$90,423	\$84,982
Median House Value	\$173,242	\$189,034	\$185,410
POPULATION TRAVEL TO WORK (10 MI)			
<30 Minutes		146,652 / 75%	
30-60 Minutes		43,422 / 22%	
60+ Minutes		6,474 / 3%	

POPULATION	2 MILE	5 MILES	10 MILES	
Total Population	24,916	125,214	415,595	
Median Age	35.9	36.9	36.3	
Median Age (Male)	35.2	35.9	35.2	
Median Age (Female)	36.5	38.0	37.5	
Households	9,487	47,624	160,097	
# of persons per HH	2.62	2.61	2.55	
Average HH Income	\$92,331	\$90,423	\$84,982	
Median House Value	\$173,242	\$189,034	\$185,410	
POPULATION TRAVEL TO WORK (10 MI)				
<30 Minutes		146,652 / 75%		
30-60 Minutes		43,422 / 22%		
60+ Minutes		6,474 / 3%		





OFFICE

PROPERTY OVERVIEW

Now leasing office space in the Westgate Park office and retail development. Phase I includes one 10,500SF office building and one 10,500 SF retail building. Located just south of the flagship, Class-A, Westgate One office building and its over 700 daily employees, this property fetures a waterfront view and immediate access seating surrounding the pond.

This is a perfect place for business headquarters or services for the existing employees in Westgate One and the myriad of residential consumers in the area.

SUMMARY

Available SF	1,750 - 10,500 SF
Lease Rate	\$18.00 SF/yr
Lease Type	Modified Grass
Building Size	10,500
Market	Oklahoma City
Submarket:	Mustang, Yukon
CAM:	\$1.25/SF

LEASE OPPORTUNITY

HIGHLIGHTS

- » New Modern Construction
- » Ample Parking
- » Proximity to Retail
- » Signage Opportunities
- » Expansion Opportunities
- » Direct route to Will Rogers World Airport
- with completion of the Kilpatrick Turnpike





W E S T G A T E P A R K

OFFICE

LEASE OPPORTUNITY



LOCATION OVERVIEW

Located in developing Westgate Park on the northeast corner of W Reno Ave and Sara Rd. in the fastest growing county in the state! Conveniently located to both Kilpatrick Turnpike and I-40 and just minutes from downtown. Expansion of the turnpike provides a direct route to Will Rogers World Airport.

AREA DEMOGRAPHICS

	POPULATION	2 MILE	5 MILES	10 MILES
	Total Population	24,916	125,214	415,595
	Median Age	35.9	36.9	36.3
	Median Age (Male)	35.2	35.9	35.2
	Median Age (Female)	36.5	38.0	37.5
	Households	9,487	47,624	160,097
	# of persons per HH	2.62	2.61	2.55
	Average HH Income	\$92,331	\$90,423	\$84,982
	Median House Value	\$173,242	\$189,034	\$185,410
POPULATION TRAVEL TO WORK (10 MI)				
	<30 Minutes		146,652 / 75%	
	30-60 Minutes		43,422 / 22%	

60+ Minutes	6,474 / 39





OFFICE WESTGATE ONE

PROPERTY OVERVIEW

SUMMARY

Available SF	1,500 - 34,136 SF
Lease Rate	\$20.00 SF/yr
Year Built:	2016
Building Size	200,000
Zoning	Urban Commercial
Market	Oklahoma City
Submarket	Mustang, Yukon
САМ	\$1.25/SF

LEASE OPPORTUNITY



WESTGATE PARK DEVELOPMENT

Westgate Park development plans include the addition of +40,000sf of retail and +60,000sf of additional office. In addition to the development of multifamily units to the east, pad sites are available for a hard corner convenience store, 2-story office building, retail center and full service restaurants/fast food. Tenants in Westgate One will have immediate access to these retail, eateries, and beautiful outdoor spaces, all within minutes of downtown OKC.

HIGHLIGHTS

- » New Modern Construction
- » Ample Parking
- » Proximity to Retail
- » Signage Opportunities
- » Expansion Opportunities
- » Direct route to Will Rogers World Airport with
- completion of the Kilpatrick Turnpike

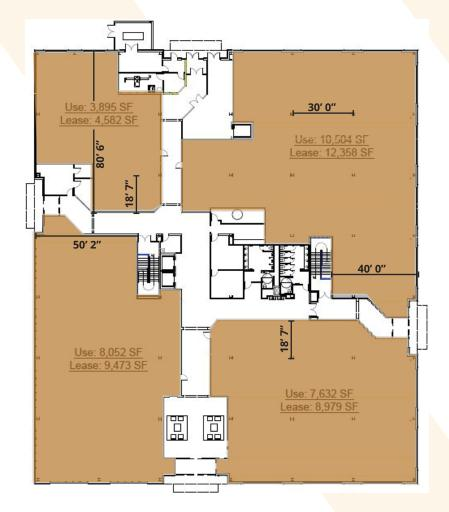


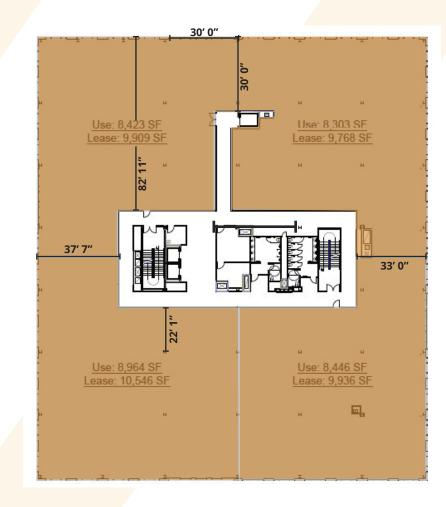




WESTGATE ONE - FLOOR ONE

WESTGATE ONE - FLOOR TWO





OFFICE

LEASE OPPORTUNITY



LOCATION OVERVIEW

Located in the developing Westgate Park on the northeast corner of W Reno Ave and Sara Rd, the Westgate One office building is conveniently located to both Kilpatrick Turnpike and I-40 and is just minutes from downtown OKC. The expansion of the turnpike provides a direct route to Will Rogers World Airport as well as an interchange at both SW 15th and SW 29th & Sara Rd.

AREA DEMOGRAPHICS

60+ Minutes

POPULATION	2 MILE	5 MILES	10 MILES	
Total Population	24,916	125,214	415,595	
Median Age	35.9	36.9	36.3	
Median Age (Male)	35.2	35.9	35.2	
Median Age (Female)	36.5	38.0	37.5	
Households	9,487	47,624	160,097	
# of persons per HH	2.62	2.61	2.55	
Average HH Income	\$92,331	\$90,423	\$84,982	
Median House Value	\$173,242	\$189,034	\$185,410	
POPULATION TRAVEL TO WORK (10 MI)				
<30 Minutes		146,652 / 75%		
30-60 Minutes		43,422 / 22%		





6,474 / 3%



PROPERTY OVERVIEW

As part of the developing Westgate Park, this mixed-use property has frontage on N Sara Road and W Reno Ave. Westgate Park features the flagship Westgate One office building, home to NTT DATA. Existing development plan includes retail and eateries, additional office buildings, and 444 Class A apartment homes. Lot sizes & pricing varies, ranging from \$7.50/ SF - \$15.00/SF.

SUMMARY

Sale Price:	\$7.50 - \$15.00/sf
10 Lots:	Variable Sizes
Zoning:	Urban Commercial
Market:	Oklahoma City
Submarket:	Mustang, Yukon

INVESTMENT OPPORTUNITY





HIGHLIGHTS

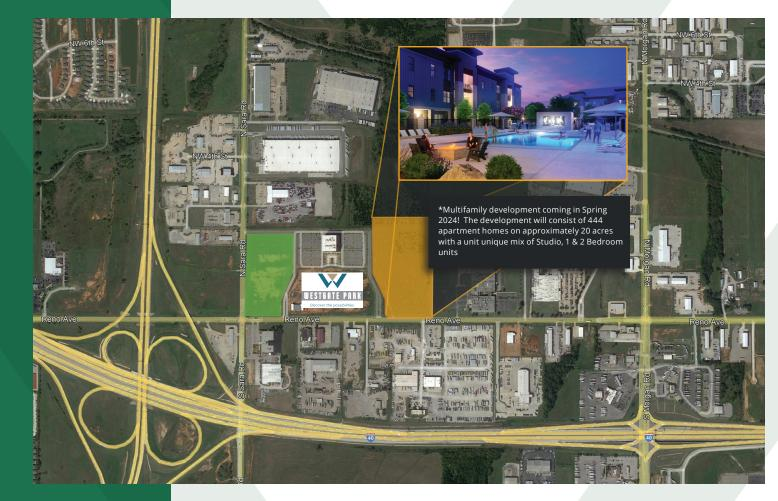
- » Traffic Counts 10,000 and higher
- » 1,000 Daily employees in place at Westgate One
- » Immediate proximity to I-40 & Kilpatrick Turnpike
- » Turnpike expansion includes interchanges at SW 15th & SW 29th at Sara Road
- » Four miles West from The Outlet Shops of OKC
- » Surrounded by Yukon & Mustang Schools

 \mathbf{X} WESTGATE PARK

with a unit unique mix of Studio. 1 & 2 Bedroom

LAND

INVESTMENT OPPORTUNITY



LOCATION OVERVIEW

Located in the developing Westgate Park on the northeast corner of W Reno Ave and Sara Rd, the Westgate One office building is conveniently located to both Kilpatrick Turnpike and I-40 and is just minutes from downtown OKC. The expansion of the turnpike provides a direct route to Will Rogers World Airport as well as an interchange at both SW 15th and SW 29th & Sara Rd.

AREA DEMOGRAPHICS

POPULATION	2 MILE	5 MILES	10 MILES
Total Population	24,916	125,214	415,595
Median Age	35.9	36.9	36.3
Median Age (Male)	35.2	35.9	35.2
Median Age (Female)	36.5	38.0	37.5
Households	9,487	47,624	160,097
# of persons per HH	2.62	2.61	2.55
Average HH Income	\$92,331	\$90,423	\$84,982
Median House Value	\$173,242	\$189,034	\$185,410

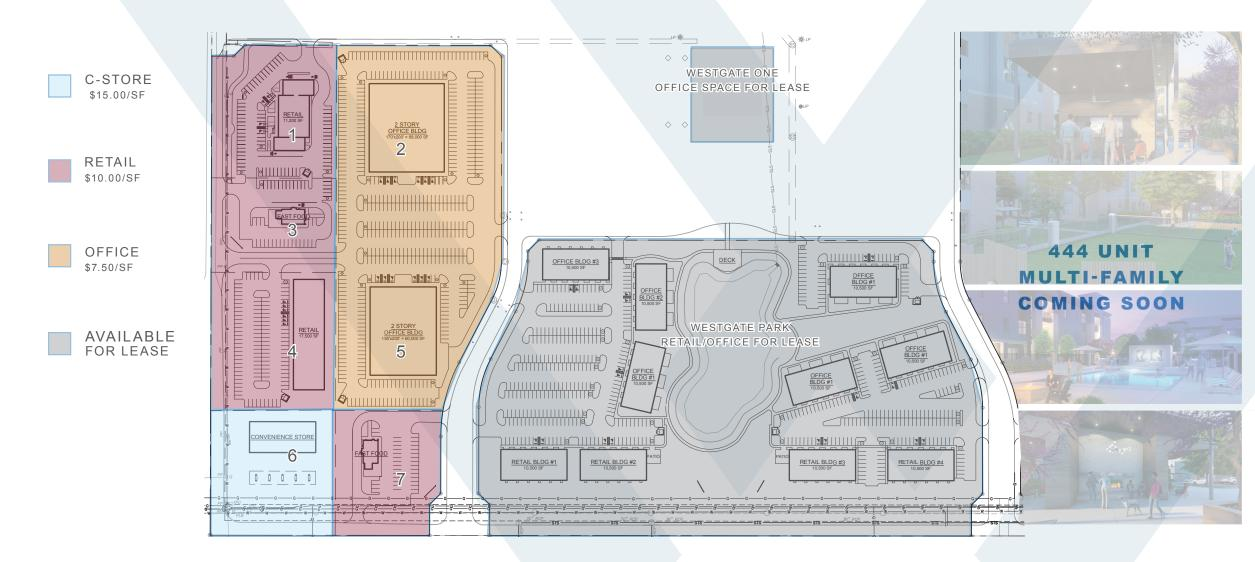
POPULATION TRAVEL TO WORK (10 MI)

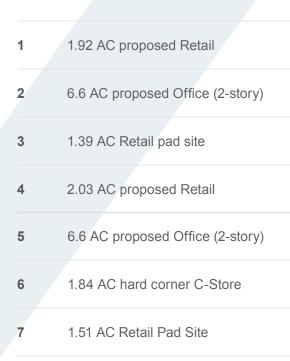
<30 Minutes	146,652 /
30-60 Minutes	43,422 / 2
60+ Minutes	6,474 / 3%

75%

22%







WESTGATEPARKOKC.COM

10433 W RENO AVE | OKLAHOMA CITY, OK 73127



LEVI BALLARD | NEWMARK ROBINSON PARK

LBALLARD@NEWMARKRP.COM | (405) 208-8639 OFFICE

(405) 426-5592 CELL

BRANDON BIRDWELL | NEWMARK ROBINSON PARK

BBIRDWELL@NEWMARKRP.COM | (405) 463-3239 OFFICE

(405) 612-4639 CELL